ANCIENT HISTORY

The Roman Empire Christoph Suter



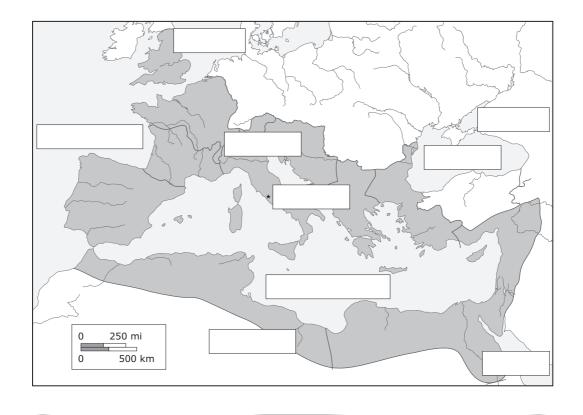
Comparing maps from Roman and from modern times

Reading

1. Below is a map of the Roman Empire from the 2nd century AD. Read the text and fill in the boxes in the map with these names:

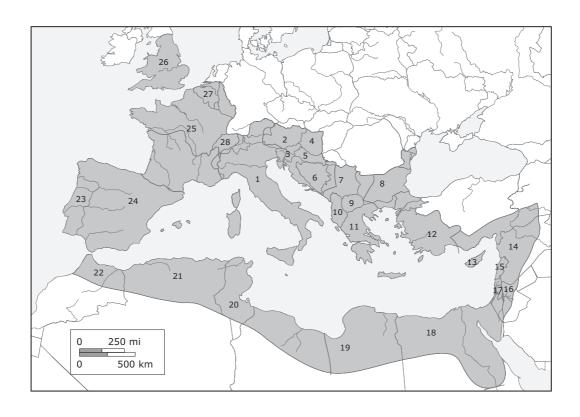
Europe	Africa	Asia	Mediterranean Sea	Atlantic Ocean	
North Sea	Black Sea	Red Sea	Rome		

The Roman Empire was one of the largest and most powerful empires in human history. Originating from the city of Rome in Italy, it extended over three continents: Europe in the north, Africa in the west, and Asia in the east. It surrounded the Mediterranean Sea and reached to the Atlantic Ocean to the west, the North Sea to the north, the Black Sea and the Caspian Sea to the east and the Red Sea to the south.





- 2. Mark the place where you live on the map. Was it once part of the Roman Empire?
- 3. Below is a modern map of the same area, colour the countries which were part of the Roman Empire. Use two different colours, one for countries which were Roman as a whole and one for countries which were partly Roman.



With a partner, write the numbers for the countries in the map. Check with an atlas.

Albania
Algeria
Armenia
Austria
Azerbaijan
Belgium
Bosnia and Herzegovina
Bulgaria
Croatia
Cyprus
Egypt
France
Georgia
Germany
Greece
Hungary
Iran
Iraq
Israel
Italy
Jordan
Lebanon
Libya
Macedonia
Morocco
Portugal
Romania
Serbia
Slovenia
Spain
Switzerland
Syria
Tunisia
Turkey
United Kingdom

Useful language

I think number 3 is/must be
Number 7 is definitely
Do you think number 17 might be?
Are you sure?
Yes, I think that's right
No, is number 33.



TEACHER'S NOTES

The Roman Empire



Overview

Students compare a map of the Roman Empire to a modern map.

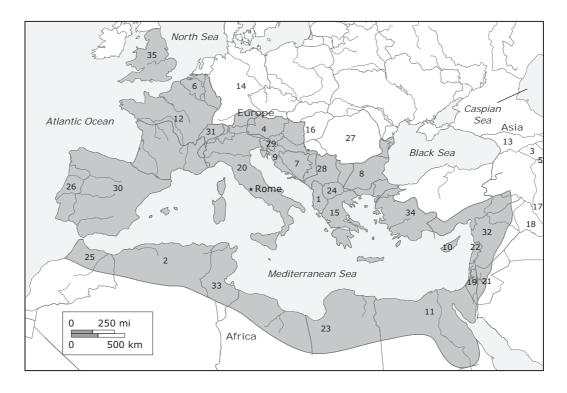
Learning objectives

- to perceive the area of the Roman Empire at the time of its largest expansion
- to relate this area to a modern map and to modern countries
- to practise talking about geographic orientation

Comparing maps from Roman and from modern times

Reading, Writing

- Atlases are needed for part of this activity.
- Students can work individually or in pairs.
- Ask them to re-read the text after filling in the names on the map in order to check if it is correct.
- Make two examples for colouring in countries in class first. Possibly starting with your country.
- Point out that rivers and coastlines are a reliable reference for comparing the modern map to the map of the Roman Empire.
- It might be rather demanding for students to find the right number for some of the countries, so they may use the atlas right away.





1	W	Albania	19	W	Israel
2	Р	Algeria		W	Italy
3	Р	Armenia		Р	Jordan
4	Р	Austria		W	Lebanon
5	Р	Azerbaijan		Р	Libya
6	W	Belgium	24	W	Macedonia
7	W	Bosnia and Herzegovina	25	Р	Morocco
8	Р	Bulgaria	26	W	Portugal
9	W	Croatia	27	W	Romania
10	W	Cyprus	28	W	Serbia
11	Р	Egypt	29	W	Slovenia
12	W	France	30	W	Spain
13	Р	Georgia	31	W	Switzerland
14	Р	Germany	32	Р	Syria
15	W	Greece	33	W	Tunisia
16	Р	Hungary	34	W	Turkey
17	Р	Iran	35	Р	United Kingdom
18	Р	Iraq			

W = whole country Roman, P = part of the country Roman